



## in Collier County

June 2016

This map was prepared by the Water Quality Standards Program, Division of Environmental Assessment and Restoration. For more information please contact (850) 245-8346.

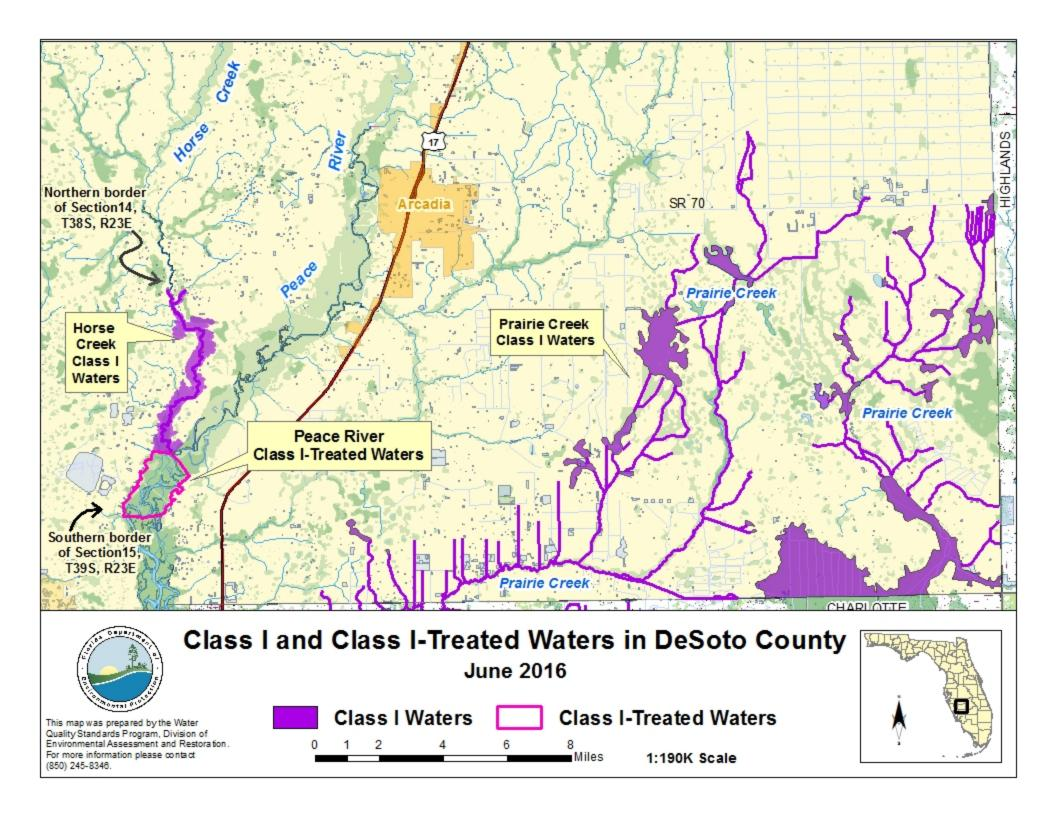


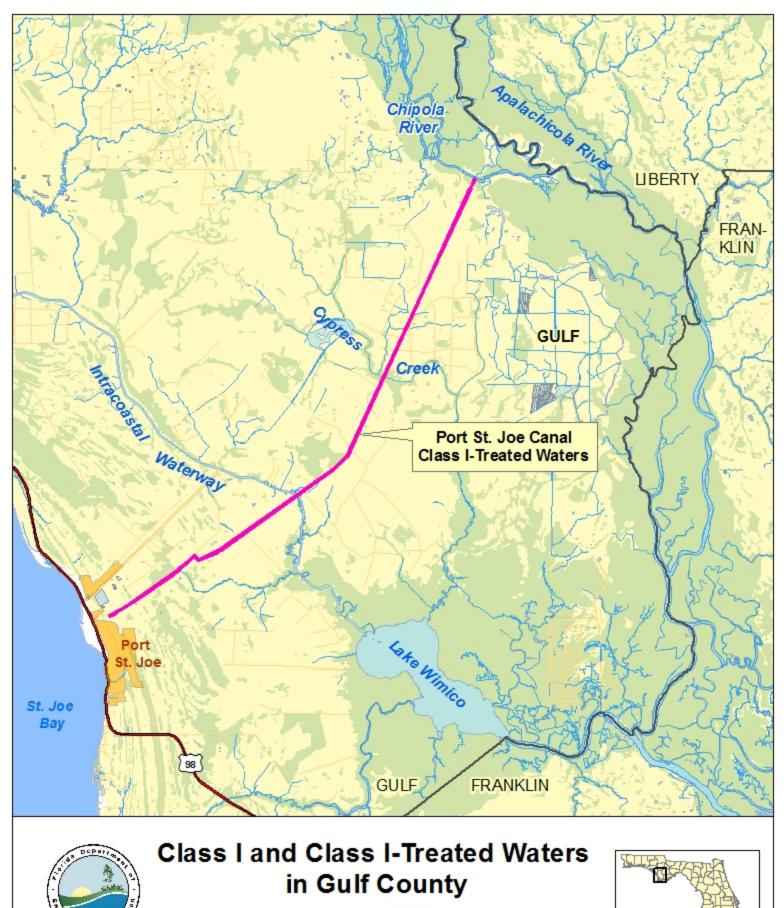
**Class I-Treated Waters** 

0.25 0.5 Miles

1:30K Scale









June 2016



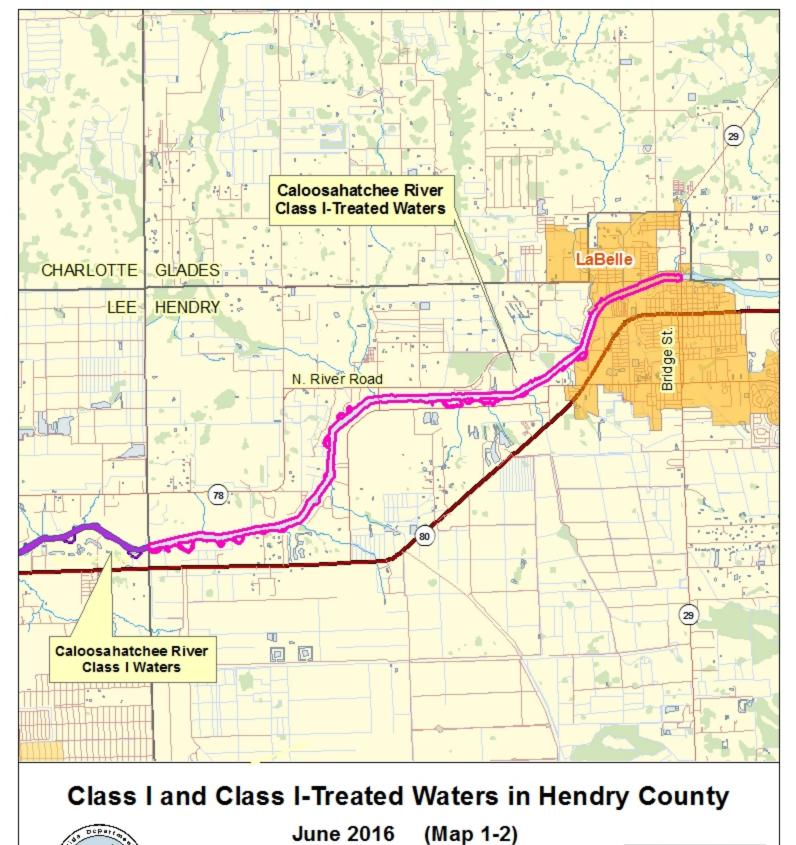
**Class I-Treated Waters** 



1:175K Scale



This map was prepared by the Water Quality Standards Program, Division of Environmental Assessment and Restoration. For more information please contact (850) 245-8346.



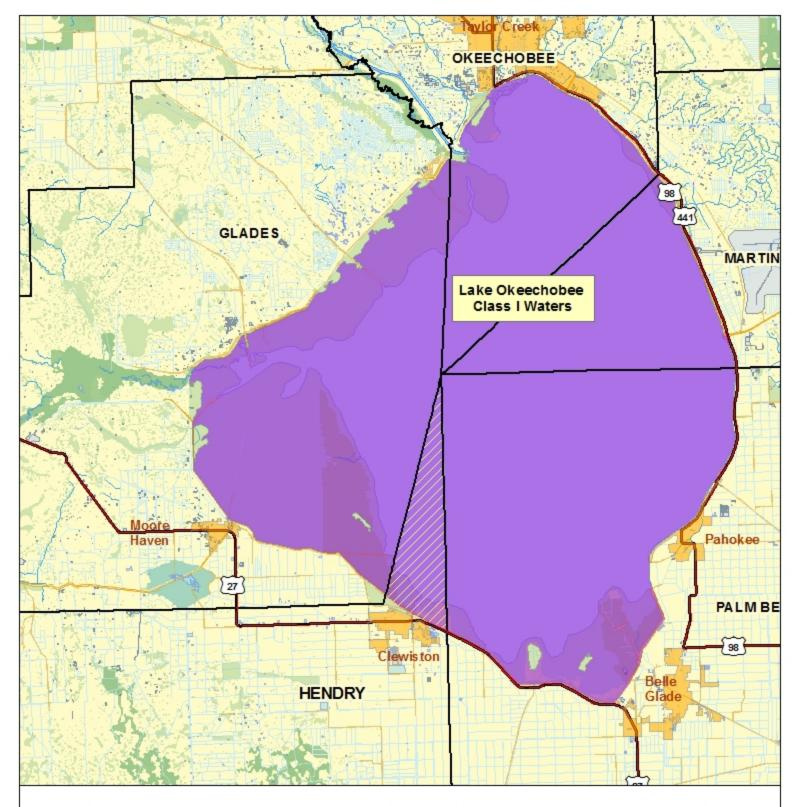


**Class I-Treated Waters** 

Class | Waters (in Lee Co.)

This map was prepared by the Water Quality Standards Program, Division of Environmental Assessment and Restoration. For more information please contact (850) 245-8346. 0

0 0.5 1 2 3 4 Miles **1:90K Scale** 



## Class I and Class I-Treated Waters in Hendry County

(Map 2-2)



June 2016 (Ma

Class | Waters Hendry County

Class | Waters (other counties)

This map was prepared by the Water Quality Standards Program, Division of Environmental Assessment and Restoration. For more information please contact (850) 245-8346.

0 1 2 3 4 5 10 15 Miles 1:350K Scale



