

# History of Trail Planning



# Serving Residents & Destinations

- Pinellas County
  - 80K Low-Income within 1 mile of trail
- Hillsborough County
  - 100K Low-Income within 1 mile of trail
- Manatee County
  - 24% Low-Income & 29% Minority in Cities of Palmetto and Bradenton
- Sarasota County
  - Pinecraft Amish & Mennonite Community
- Charlotte County
  - 12.7% Low-Income
- Lee County
  - 158K brought bikes on LeeTran in 2015
- Collier County
  - 13% Low-Income



### (Eco) Tourism & Economic Development



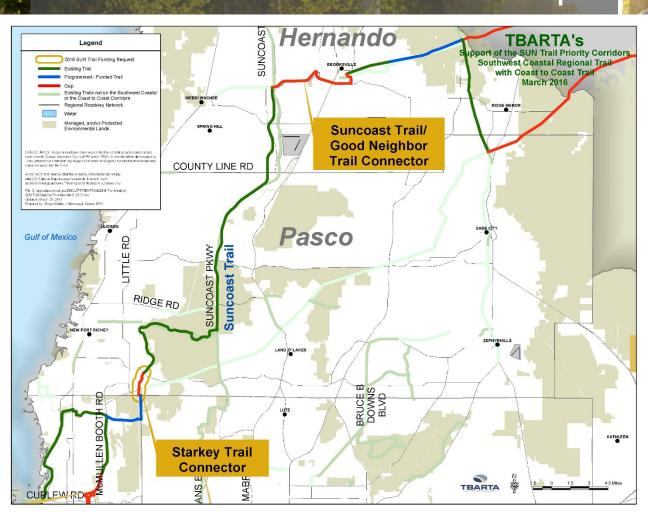
Beaches - State Parks - Waterways - Everglades - Baseball





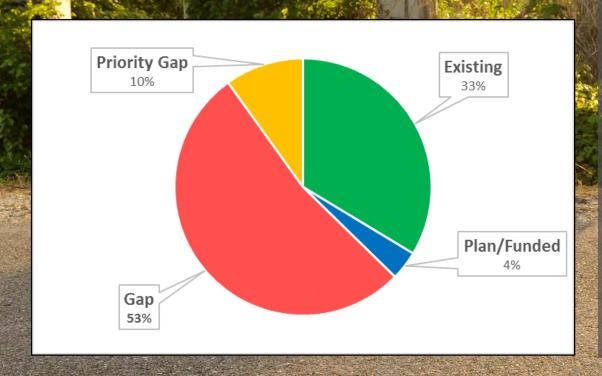
### Proposed Five-Year Plan





### Proposed Five-Year Plan

# Southwest Coastal Regional Trail (Miles)



- Existing Planning Documents
  - Municipal, County, & Regional Level
- Public/Private Investment
  - Trails, Bridges, & ROW
  - Trust for Public Land,
     FDOT D7 & DI, Cities,
     and Counties
- Operations & Maintenance
  - Conservation & Environmental Lands Management
  - County Commitment for O&M



## **Pinellas County**



#### **MAJOR ASSET** Courtney Campbell Trail:

- Completed in 2015
- Major Regional Link

#### PROPOSED FIVE-YEAR PLAN

#### **Pinellas Trail Loop**

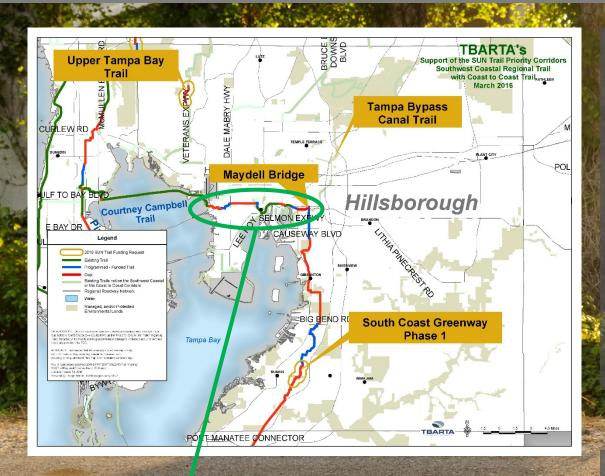
- 70-mile
- Phase I (\$5.5m) Funded
- Phases 2-4 requesting \$4.5-25m for design/build

#### **WORTH NOTING**

Serving Downtown
Populations & Destinations

 St. Petersburg, Clearwater, Dunedin, Tarpon Springs, Safety Harbor, Largo, Palm Harbor, Belleair, Seminole

# Hillsborough County



#### **OPPORTUNITY Westshore to Downtown:**

- Tampa Bay Express
- Multi-Use Trail & Multimodal Transportation

#### PROPOSED FIVE-YEAR PLAN

# South Coast Greenway (Phase I)

- 2.3-mile segment
- TECO ROW
- \$2.2m for Construction

#### **Maydell Bridge**

• U.S. 41

#### **WORTH NOTING**

- Westshore Regional Multimodal Center
- Greenways Master Plan

## Manatee & Sarasota County



#### **OPPORTUNITY** Manatee County Gap

- Central Manatee Network Alternative Analysis Study
- Barrier Island Study (\$675k) beach access

# PROPOSED FIVE-YEAR PLAN

#### Willow-Ellenton Trail

- 3-mile FGTSystem Priority
- \$300k for PE

# The Legacy Trail (Extension)

- Existing Rail Corridor
- \$16-20m + ROW

#### **WORTH NOTING**

Partnership History
 Among Trust for Public
 Land & Friends of Legacy
 Trail.

### Charlotte, Lee, & Collier Counties



#### PROPOSED FIVE-YEAR PLAN

#### **Burnt Store Road**

- Charlotte-Lee Connector
- \$1.7m Design/Construction

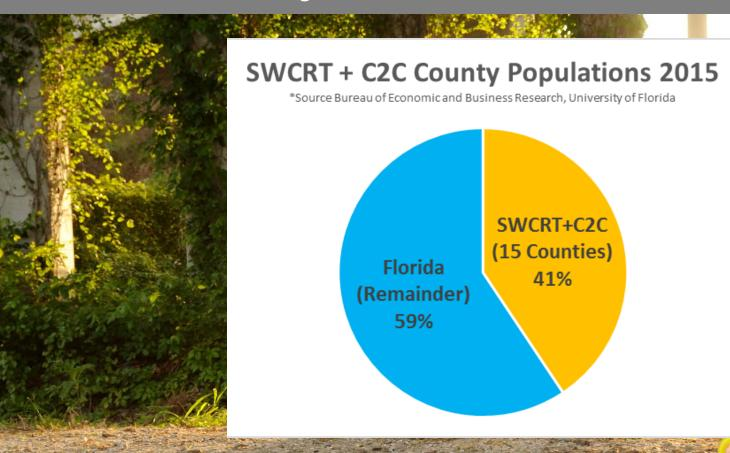
#### **Charlotte Lee Hendry**

- 6.5-mile City of Cape Coral
- \$7.8m Design/Construction

# John Yarborough Linear Park (Extension)

1.7-mile gap \$400k PD&E

# **Priority Corridor Network**













Hillsborough MPO Metropolitan Planning for Transportation











Polk Transportation Planning Organization

- ✓ C2C+SWCRT = 15Counties & 520 miles
- ✓ C2C+SWCRT 2040 Population = +11m
- ✓ When completed will be Nation's largest network of locally connected trails
- ✓ O&M History/Support
- ✓ Proposed Five-Year Funding Plan
- √ 70 Letters of Support

